SCIENTIFIC REPORTS

natureresearch

OPEN

Long-term performance of seagrass restoration projects in Florida, USA

Ryan J. Rezek¹, Bradley T. Furman², Robin P. Jung², Margaret O. Hall² & Susan S. Bell^{1*}

Seagrass restoration is a common tool for ecosystem service enhancement and compensatory mitigation for habitat loss. However, little is known about the long-term performance of these projects. We identified seagrass restoration projects by reviewing historic permitting documents, monitoring reports, and studies conducted in Florida, USA, most of which have not been cited previously in peer-reviewed literature. We then revisited 33 seagrass restorations ranging in age from 3 to 32 years to compare seagrass percent cover, species diversity, and community structure in restored and contemporary reference seagrass beds. We found that 88% of restoration projects continued to support seagrass and, overall, restored percent cover values were 37% lower than references. Community composition and seagrass percent cover differed from references in projects categorized as sediment modification and transplant restorations, whereas all vessel damage repair projects achieved reference condition. Seagrass diversity was similar between restored and reference beds, except for sediment modification projects, for which diversity was significantly lower than in reference beds. Results indicate that restored seagrass beds in Florida, once established, often exhibit long-term persistence. Our study highlights the benefit of identifying and surveying historic restorations to address knowledge gaps related to the performance and long-term fate of restored seagrass beds.

Seagrass meadows provide a variety of critical ecosystem services, including fisheries enhancement^{1–3}, coastal erosion reduction^{4,5}, and water quality improvement⁶, and have undergone extensive damage in many areas. Seagrass habitat loss has been linked to anthropogenic disturbances, including nutrient loading, coastal development, and vessel impacts^{7–9}. Presently, seagrass meadows are among the most threatened ecosystems on earth, having lost an estimated 29% of areal cover since 1879⁹. The true status of seagrass meadows, however, is not well known¹⁰, given that the majority of seagrasses are found in subtidal areas where damage can go unseen and/or monitoring programs have not yet been established.

Seagrass restoration has become a common management tool for recovering the ecological functions and services lost due to habitat fragmentation and degradation¹¹⁻¹³. Yet, recent estimates have ranked seagrass beds among the most expensive coastal habitats to restore¹⁴, and the success of restoration projects can be difficult to predict. The latter is evident from systematic reviews of seagrass restoration that have highlighted the uncertainty of successful outcomes. In 1998, 50% of seagrass restoration projects in the United States failed to meet stated success criteria¹¹, and a more recent study reported global seagrass survival rates of 37%¹³ among restoration trials. The comparatively low rate of restoration success has been attributed to a variety of factors including inappropriate site selection (e.g., poor sediment or hydrological conditions), natural environmental perturbations, insufficient planting efforts, and/or ongoing human stressors^{11,13,15}.

An important goal for any restoration effort is that the ecosystem becomes resilient to normal ranges of environmental stress and has the capacity to persist in the absence of ongoing human intervention¹⁶. However, this remains difficult to assess as most studies on seagrass restoration undergo a short monitoring period, with a median duration of 1–1.5 years^{11,17}. Some studies have monitored the performance of restorations for 2 to 3 years post-planting^{18–21}, but very few have extended the evaluation beyond 5 years^{17,22,23}, calling into question the long-term (i.e., >5 years) effectiveness of seagrass restoration as a management tool. Despite appeals to expand monitoring periods and to document long-term restoration performance^{14,15,17,19,24,25}, the availability of long-term monitoring data from past seagrass restorations remain limited.

Seagrass mitigation, i.e., restoration activities undertaken to compensate for damage to seagrass beds, is generally required in the USA as a condition for the issuance of permits for public and private development projects that destroy seagrasses, in compliance with the "no net loss" wetlands policy outlined in Section 404 of the Clean

¹Department of Integrative Biology, University of South Florida, 4202 E Fowler Ave, Tampa, FL, 33620, USA. ²Fish and Wildlife Research Institute, Florida Fish and Wildlife Conservation Commission, 100 8th Ave SE, St., Petersburg, FL, 33701, USA. *email: sbell@usf.edu

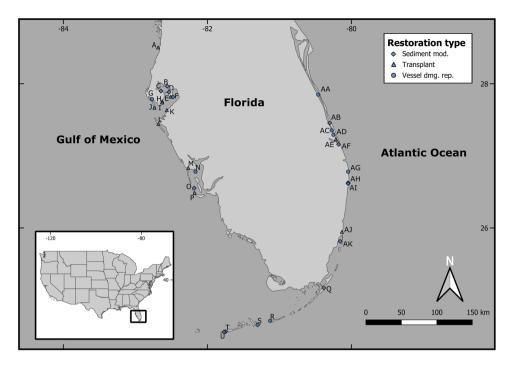


Figure 1. Map of seagrass restoration sites visited in this study, with restoration type (sediment modification, transplant, vessel damage repair) indicated. Map generated using QGIS (version 3.0.1, http://qgis.osgeo.org).

Water Act²⁶. Seagrass mitigation efforts are especially common in the subtropical coastal waters of Florida, USA, where extensive and widely distributed seagrass meadows have been subjected to impacts arising from human population growth and coastal urbanization²⁷. As a result, a substantial number of mitigation projects have been conducted in Florida, although the data contained in permit documentation and monitoring have been largely overlooked in the peer-reviewed literature, with the reports themselves scattered among numerous state and federal agencies. Lack of accessibility is disconcerting because reporting data represent the accumulated knowledge of practitioners and researchers with respect to design, implementation, and monitoring of seagrass restoration projects. Its absence from the primary literature, therefore, risks redundant experimental work and avoidable negative outcomes¹⁵.

Given the common use of seagrass restoration to offset anthropogenic habitat degradation, it is important to gain a comprehensive understanding of the long-term performance of these projects to evaluate their effectiveness as a tool for ecosystem management and advance the field of coastal restoration ecology. In this study, we identified seagrass restoration projects by reviewing historic permitting documents, monitoring reports, and studies conducted in Florida, most of which have not been cited previously in peer-reviewed literature. We then revisited and surveyed historic projects that were originally deemed successful, or were trending towards success, to evaluate seagrass abundance and community composition in comparison to contemporary natural references. Using this approach, we evaluated the long-term status of restoration projects, identified the effectiveness of different restoration strategies, and characterized current structural attributes of restored seagrass communities.

Results

Seagrass cover. Thirty-three sites, composed of seagrass restoration projects and their respective natural references, were selected for sampling in Florida coastal waters, spanning latitudes from 24.5° to 28.5° N (Fig. 1; Table 1; Supplemental Table S1). Seagrass was found in 88% of restoration projects (29/33) sampled in this survey. Mean seagrass percent cover values ranged from 0 to 98.6% in restoration projects with a grand mean of $41.7 \pm 5.8\%$ (median = 35.6%); references ranged from 0 to 99.9% with a grand mean of $68.4 \pm 5.9\%$ (median = 84.5%) (Fig. 2; Supplemental Table S2). Among sites comparatively evaluated for seagrass abundance (n = 31), 52% (n = 16) of restorations had significantly lower percent cover than their respective references, and 1 site (3%) had significantly greater cover in restored beds (Fig. 3A). When compared by restoration type, seagrass percent cover in restored beds was significantly lower than reference beds in 62% (8/13) of sediment modification and in 73% (8/11) of transplant sites. No vessel damage repair projects differed from references in terms of percent cover (0/7).

When all sites were considered, mean seagrass percent cover was $37.2 \pm 7.6\%$ lower in restored seagrass beds than respective reference beds, with a mean difference of -29.1 pp (95% CI = -31.5, -26.6) (Fig. 3B). When compared by restoration type, percent cover in restored beds was found to be $46.8 \pm 11.3\%$ lower than reference beds in sediment modification sites (mean difference [95% CI] = -35.9 pp [-40.1, -31.4]), $40.6 \pm 13.6\%$ lower than reference beds in transplant sites (mean difference [95% CI] = -37.7 pp [-41.1, -33.7]), and statistically indistinguishable from reference beds in vessel damage repair sites (Fig. 3B).

Site ID	Rest. type	Hab. Mod.	Purpose	Year sampled	Age at visit (yr)	Area (ha)
А	ТР	PU	М	2018	8	2.841
AA	VD	ST	М	2016	8	0.283
AB	SM	SF, PU	М	2016	12	0.769
AC	VD	VR	М	2016	5	0.008
AD	VD	PU	М	2016	8	0.004
AE	TP	PU	М	2016	10	0.015
AF	SM	SR	М	2016	7	0.058
AG	VD	VR	М	2016	7	0.085
AH	SM	FL	М	2016	13	18.211
AI	SM	FL	М	2018	4	1.837
AJ	TP	PU	М	2016	9	0.105
AK	SM	SF, PU	М	2018	3	6.718
В	SM	SF, PU	М	2016	10	0.405
С	SM	SF	М	2016	8	1.267
D	SM	SR	М	2016	13	0.113
Е	ТР	PU	R	2018	12,9,8ª	0.360
F	SM	BW ^b	R	2018	8	2.882
G	VD	ST	М	2016	7	0.032
Н	ТР	BW, PU	М	2018	15	0.016
Ι	TP	PU	R	2018	31	0.060
J	TP	PU	R	2018	16	0.608
K1	TP	PU, BW	М	2018	18	7.236
K2	SM	SR, PU	М	2018	18	8.555
L	TP	PU	М	2016	13	0.469
М	TP	PU	М	2016	8	0.008
N	VD	ST, PU	М	2016	9	0.016
0	SM	SF	R	2016	7	0.037
Р	ТР	PU	М	2016	8	0.445
Q	SM	SR, PU	М	2016	32	5.666
R	VD	ST	R	2016	8	0.364
S	SM	SR, PU	М	2016	13	0.162
Т	SM	SF, PU	М	2018	6	1.056
U	SM	SF, PU	М	2018	18	1.052

Table 1. Restoration project data indicating the restoration type (SM = sediment modification; TP = transplant; VD = vessel damage repair), habitat modifications (PU = seagrass planting units; SF = sediment fill; SR = sediment removal; BW = breakwater; ST = sediment tubes; VR = vessel removal), purpose of project (M = mitigation, R = habitat restoration), year of site visit, the age of the restoration when sampled, and sampled area of restoration. ^aRestoration took place in 3 phases over time. ^bBreakwater construction only, considered SM because the goal was to accrete sediment.

Seagrass diversity. Six seagrass species were identified in field surveys (Supplemental Table S3), with *Thalassia testudinum* and *Halodule wrightii* being the two most prevalent in both restored and reference beds. Among sites comparatively evaluated for seagrass diversity (n = 29), inverse Simpson diversity index ($1/\lambda$) ranged from 1.00 to 1.76 in restored beds (mean = 1.21 ± 0.04) and 1.00 to 2.05 in reference beds (mean = 1.28 ± 0.06). Seagrass diversity in restored beds was significantly lower than references in 17% (5/29) of sites and significantly greater in 10% of sites (3/29) (Fig. 4A). Seagrass diversity in restored beds was similar or greater than reference values in all transplant and vessel damage repair sites but significantly lower than reference beds in 38% (5/13) of sediment modification sites.

Seagrass diversity in restorations was $3.0 \pm 3.2\%$ lower than references on average, with a paired mean difference of -0.07 (95% CI = -0.10, -0.03) (Fig. 4B). This minor overall difference was due to seagrass diversity being $11.3 \pm 5.3\%$ lower in restored beds than reference beds in sediment modification sites (mean difference [95% CI] = -0.20 pp [-0.27, -0.14]), while diversity in transplant and vessel damage repair sites were not significantly different when examined independently (Fig. 4B).

Seagrass community composition. The results of a 2-way PERMANOVA on species relative abundance data indicated a significant interaction between bed type (restored/reference) and restoration type (Table 2). Post-hoc pairwise comparisons indicated that seagrass community composition differed between restored and reference beds in sediment modification (P < 0.01) and transplant (P < 0.01) sites (Table 2; Fig. 5A,B). Community composition in vessel damage repair projects did not differ from references (P = 0.59). Overall,

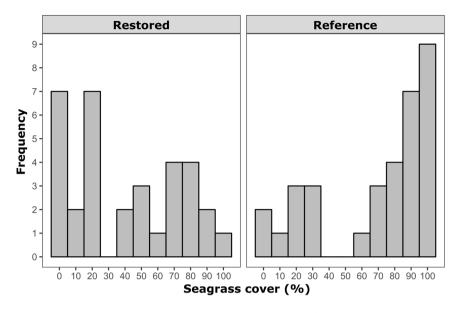


Figure 2. Mean percent cover of seagrass from restored and reference beds across sites (10% increments; n=33).

seagrass community dissimilarity was primarily driven by a greater relative abundance of *H. wrightii* and a lower relative abundance of *T. testudinum* and *Syringodium filiforme* in restored beds in comparison to reference beds (Fig. 5A,B; Table 3). Differences in the relative abundance of these three species contributed to 77.8% of the cumulative compositional dissimilarity between restored and reference beds (Table 3).

Influence of restoration age on recovery. Restoration age was not a significant factor in explaining mean differences in percent cover between restored and reference beds across sites for any restoration type (P > 0.05; Supplemental Fig. S1). Seagrass diversity was found to increase relative to references with restoration age in sediment modification projects ($F_{1,11} = 7.0$, P = 0.02, $R^2 = 0.33$; Supplemental Fig. S2). Restoration age did not explain the variation in seagrass diversity relative to reference controls for transplant or vessel damage repair projects (P > 0.05).

Discussion

This study represents the largest and most comprehensive effort to revisit and evaluate historic seagrass restoration projects to date. By implementing standardized sampling methodologies and benchmarking restoration performance against references, we were able to characterize structural attributes of restored beds and evaluate the magnitude of difference in these attributes from natural equivalency. While previous literature-based studies provide a critical perspective on restoration outcomes over broad geographical ranges^{11,13,14}, the ability of these analyses to describe the structure and performance of restored seagrass beds quantitatively has been limited by short-term monitoring durations, frequent lack of natural reference monitoring, and highly variable data formats provided in project reports. Our findings provide a unique perspective on seagrass restoration particularly with regard to community structure in restored seagrass beds and long-term restoration performance.

Seagrass restoration has frequently been viewed as an unpredictable management strategy, often with poor results^{11,13–15}. A recent literature review conducted by van Katwijk *et al.*¹³ evaluated 1786 restoration trials and reported estimated seagrass restoration trial survival rates of 37% overall and 42% survival for large restorations (>100,000 shoots/seeds planted) after 22 months. The survival rate of individual planting units has also been estimated at 38% based on literature analysis¹⁴. These studies demonstrate that loss of seagrass in the early stages of projects remains a major hurdle in seagrass restoration. However, in contrast to the low initial survival rates previously reported, we observed long-term seagrass restoration efforts initially deemed successful or trending toward success by Florida practitioners have created habitat capable of persisting for years to decades after management action. Our findings are promising, in that they demonstrate the long-term stability of seagrass restorations that survive beyond an initial establishment period and confirm the effectiveness of seagrass restoration as a tool for supporting the recovery of lost or degraded habitats. We conclude that seagrass restorations in Florida that persist unaided, do so as a result of sufficient planting efforts, appropriate site selection, and/or the use of adaptive management practices.

Seagrass abundance in restored beds varied substantially among projects and was generally sparser than reference beds, particularly within transplant and sediment modification sites. The absence of a temporal effect on seagrass percent cover suggests that adopting space for time substitution may be inappropriate at the timescales tested here (3–32 years after restoration) and/or that inter-annual variability in percent cover might be sufficiently high to mask decadal trends in restoration trajectories. Also, idiosyncratic aspects of project history, such as location, restoration methodology, and environmental fluctuations, likely result in substantial variation in project

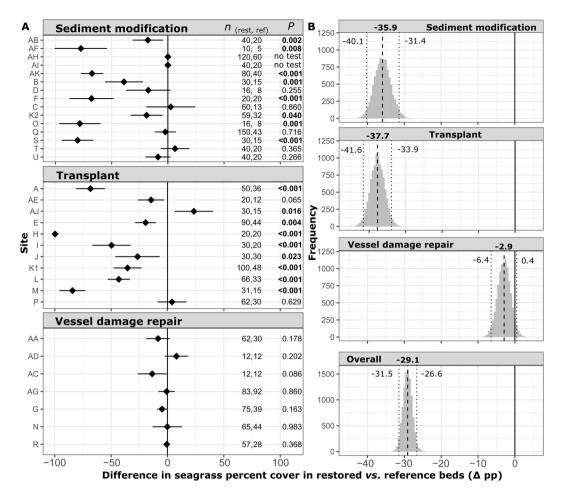
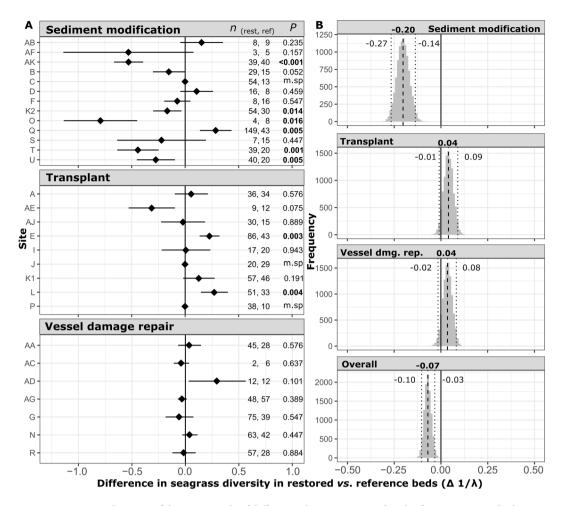


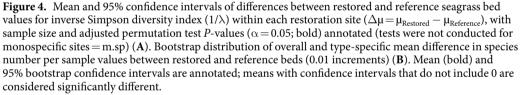
Figure 3. Mean and 95% confidence interval differences of seagrass percent cover between restored and reference bed in each site ($\Delta \mu = \mu_{Restored} - \mu_{Reference}$). Values represent percentage points (pp), with sample size and adjusted permutation test *P*-values ($\alpha = 0.05$; bold) annotated (no test = no seagrass in restoration or references) (**A**). Bootstrap distribution of overall and restoration type-specific mean differences in seagrass cover between restored and reference beds (0.5 increments) (**B**). Mean (bold) and 95% bootstrap confidence intervals are annotated; means with confidence intervals that do not include 0 are considered significantly different.

performance, potentially overriding age-associated trends in the recovery of seagrass abundance in this study; a larger sample set may be needed to further evaluate the role of age in recovery potential.

Development of seagrass cover is strongly influenced by physical processes, such as wind wave oscillation, current speed, and light availability, which all affect the growth and expansion of seagrasses and contribute to the characteristically heterogeneous structure of natural seagrass beds²⁸. Seagrass abundance, as captured by visual estimates of percent cover, is also strongly influenced by relationships among complex self-reinforcing feedback mechanisms which can reduce the impacts of environmental fluctuations, or alternatively, limit seagrass recovery or lead to sudden unexpected shifts towards undesirable states^{29,30}. Seagrass restorations may often fail to achieve the areal size or plant density necessary to activate self-sustaining positive feedback mechanisms necessary to advance recovery. Self-sustaining feedback mechanisms, such as the trapping of suspended sediments which further increases light penetration, sediment oxygenation which alleviates sulfide toxicity, and water current dampening effects of seagrass canopies which reduce physical stress, can strongly influence the recovery trajectory in seagrass beds (see Maxwell *et al.*³⁰ for review). Focusing restoration efforts on large-scale plantings¹³ and implementing adaptive management strategies³⁰ have been suggested as a means of overcoming feedback-loop barriers that may limit seagrass recovery.

Owing to low species richness in most temperate and subtropical seagrass systems, species diversity has rarely been considered in restoration planting or monitoring. Thus, our comparison of seagrass diversity between natural and restored beds in Florida settings represents a new approach to quantifying restoration performance in the region. Natural patterns in species diversity exist within seagrass-dominated seascapes and can be dependent upon a variety of environmental drivers and disturbance histories such that a simple relationship between species diversity and age of restoration across studies may not exist. We found that the differences in seagrass diversity from restored versus natural seagrass beds were similar in all transplant and vessel damage repair projects. This was not true for restoration via sediment modification, where seagrass species diversity was lower than

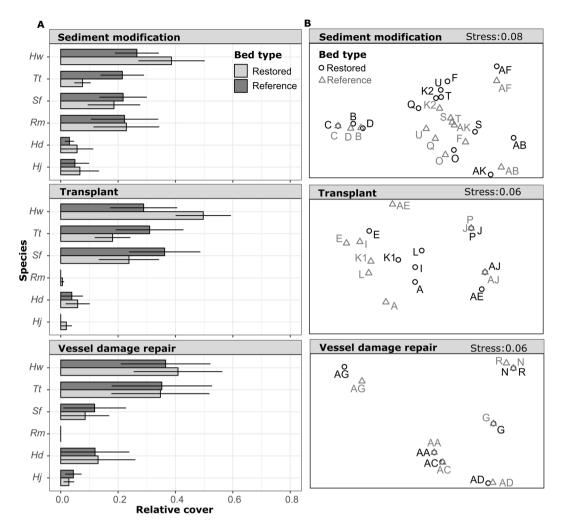


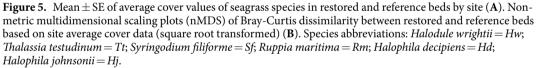


	df	SS	MS	F	R ²	Р
Bed	1	8.62	8.62	31.39	0.016	0.0001
Туре	2	36.33	18.16	66.12	0.067	0.9999
Bed*Type	2	5.80	2.90	10.55	0.011	0.0001
Residuals	1786	490.66	0.28		0.906	
Pairwise comp.	df	SS	MS	F	R^2	Р
Sediment modification						
Bed	1	5.48	5.48	4.46	0.028	0.0001
Residuals	690	190.11	0.28		0.97	
Transplant						
Bed	1	6.25	6.25	4.78	0.038	0.0001
Residuals	584	159.87	0.27		0.96	
Vessel damage repair						
Bed	1	1.47	1.47	2.32	0.010	0.5904
Residuals	512	140.68	0.27		0.99	

Table 2. Results of two-way permutational multivariate analysis of variance on seagrass percent cover (squareroot transformed) and pairwise comparisons of bed type (restored/reference) within restoration type (Type). Significant *P*-values are in bold ($\alpha = 0.05$).

SCIENTIFIC REPORTS (2019) 9:15514 [https://doi.org/10.1038/s41598-019-51856-9 Content courtesy of Springer Nature, terms of use apply. Rights reserved





Species	Contrib. to dissim. (%)	SD	Ave. Rest.	Ave. Ref.	Cum. sum. (%)
H. wrightii	21.3	19.0	0.433	0.287	30.5
T. testudinum	20.1	19.2	0.265	0.363	59.4
S. filiforme	12.8	19.0	0.125	0.188	77.8
R. maritima	7.0	16.0	0.106	0.050	87.7
H. decipiens	6.7	15.3	0.059	0.089	97.3
H. johnsonii	1.8	8.1	0.013	0.024	100.0

Table 3. Results of SIMPER analysis of seagrass cover data between restored and reference beds. The average contribution to community dissimilarity, standard deviation, average cover in restored and reference beds, and cumulative contribution to dissimilarity are indicated for each seagrass species. Mean dissimilarity between restored and reference beds was 69.8%, overall.

.....

comparable reference beds. Because diversity was comparatively higher in older sediment modification projects, it is possible that the response was due to poor initial sediment condition. For example, inappropriate sediment grain size range, nutrient content (N, P), organic matter content, and pore water sulfide concentration, are all known to inhibit seagrass growth^{31,32}. In saltmarshes, sediments restored using dredge/excavated material often exhibit slow recovery (28 + yrs.) of organic matter content, nutrient concentration, and heterotrophic activity^{33,34}, and unsuitable sediment composition and cohesion, leading to sediment loss and increased turbidity, have been linked to seagrass planting failures in the past³⁵. If true, it appears that sediment quality improves slowly over time.

Further, differences in seagrass community composition between restored and reference beds could be attributed to variations in life history and physiological traits among seagrass species. *Halodule wrightii* is considered a pioneering species due to its rapid branching/rhizome elongation rates, its ability to quickly colonize disturbed areas, and its wide tolerance of environmental conditions³⁶, whereas *T. testudinum* is considered the climax species in the Western Atlantic and the Gulf of Mexico with comparatively slower growth rates, slower disturbance recovery rates, and narrower environmental tolerances; *S. filiforme* generally falls between the two as an intermediate successional species^{24,36–38}. Restoration practitioners have exploited the pioneering traits of *H. wrightii* by planting it with the goal of reducing the successional time frame towards a climax community; i.e., compressed succession³⁹. The compositional dissimilarity between restored and reference beds, commonly driven by a greater relative abundance of *H. wrightii* and lower relative abundance of *T. testudinum* in restored beds (Fig. 5A, Supplemental Table S3) comports with previous studies that have found slow rates of recovery for *T. testudinum* in seagrass restorations^{24,38}. Accordingly, transplant and sediment modification projects commonly retained structural attributes characteristic of disturbed or recovering systems within the restoration timeframes examined in this study, with sparser cover and higher relative abundance of pioneering *H. wrightii*.

The variable responses of seagrass abundance in sediment modification and transplant projects may exemplify challenges associated with establishing seagrasses in un-vegetated areas where environmental conditions that initially inhibited seagrass growth are only partially abated. In contrast, vessel damage repairs achieved reference equivalency by all metrics evaluated in this study. Vessel damage repair projects inherently occur within existing seagrass beds, where there is much less uncertainty about the local environmental suitability for seagrass growth and much higher abundance of seagrass at project boundaries than other restoration type projects. Therefore, recovery is aided by lateral rhizome expansion from the surrounding meadow, so injuries resulting from propeller impacts can often recover within 5 to 10 years without further intervention^{38,40}. However, impacted areas subject to high current velocities or powerful storm events may expand due to erosion unless stabilized through the use of fill material^{41,42}. Vessel damage repair restorations were the most successful in supporting recovery to reference conditions in the study here and recovery mechanisms within vessel damage repair project have been the most thoroughly examined in Florida⁴³; because of this, vessel damage repair remains an attractive restoration target. Nevertheless, we note that restoration via vessel damage repair may not be the preferred management prescription in all cases. For example, approaches focused on seagrass protection through education, channel markings, limited-motoring zones, and enforcement may be preferable to restoration where natural recovery is likely or ongoing vessel damage is expected⁴⁴.

Seagrass restoration: the co-production of knowledge. The institutional knowledge and experience gained by private-sector restoration contractors and government permitting agencies over decades appear to have fostered restoration effectiveness in Florida and may underlie the high levels of seagrass persistence recorded in our study. Unfortunately, accessing and examining data contained in monitoring reports and permitting documentation remains challenging, as gray literature is sporadically distributed across a variety of permitting agencies and a lack of standardization in data reporting standards complicates rigorous statistical inquiry. Efforts to improve public access to permitting and monitoring documentation through establishing a searchable interagency database and implementing standardized high-resolution seagrass restoration monitoring requirements would substantially expand future efforts to learn from previous and ongoing projects. These steps would help facilitate the regional synthesis necessary to advance the field of seagrass restoration during a critical time for the management of these imperiled ecosystems.

The findings from our study can be used to advance seagrass restoration and offer guidance to managers. Beyond confirming the use of restoration as a tool for seagrass ecosystem management, the compendium of past restoration projects and companion natural reference conditions demonstrate the possible suite of outcomes from seagrass restoration efforts and offer practical information on the success of different types of seagrass restoration methods and feasibility of methodology (see Table 1). For example, beyond addressing a knowledge gap, the regional differences in seagrass abundance between restored and reference beds reported in this study could serve an important role as a basis for determining areal replacement ratios for compensatory mitigation⁴⁵. Likewise, managers could help improve our understanding of the relationship between seagrass species diversity and age of restoration by requiring the collection of information on species diversity for permitted projects. This information, along with revisits to older studies, could provide missing information and be used to improve the efficacy of monitoring program data.

More generally, the lack of standardization in monitoring and reporting has been a problematic issue in restoration ecology for decades⁴⁶, hampering many attempts to synthesize project information⁴⁷⁻⁵⁰. Yet, reviews and meta-analyses are considered to be among the most important sources of information to support evidence-based decision making by restoration managers and practitioners⁵¹. Monitoring historic projects is an important means of addressing knowledge gaps related to the performance, function, and the long-term status of restorations^{34,47,52-54}. Although identifying and reliably locating historic restoration sites can be challenging, and the cost of conducting these types of surveys can be considerable, we recommend that permitting entities and academic institutions invest in similar efforts in other regions to advance evidence-based management strategies and restoration guidelines.

Methods

Site selection and sampling. Seagrass restoration projects were identified through public record queries of state permitting agency databases (Florida Department of Environmental Protection, depedms.dep.state.fl.us/ Oculus; South Florida Water Management District, http://my.sfwmd.gov/ePermitting), and inquiries made to environmental consulting firms directly. Criteria for site selection included: (1) the project was between 3- and 32-years post-restoration, (2) the restoration involved active habitat modification (i.e., not limited to protection measures such as signage), (3) the restored areas could be reliably located based on spatially explicit information provided in reports, and (4) seagrass was present in the project area according to the last available monitoring report. All selected projects were deemed successful or trending towards success by authors of the last available monitoring report (using a variety of criteria), thus our monitoring evaluates performance after this assessment.

Projects were grouped into three general types based on restoration techniques and environmental context. Transplant restorations involved the moving of seagrass from existing donor beds to be planted in unvegetated areas. Sediment modification restorations incorporated topographic alterations, such as filling areas too deep for seagrass recruitment or scraping down upland/submerged sediments to a depth suitable for seagrass recruitment. These projects may or may not have incorporated seagrass transplanting. Vessel damage repair restorations took place within existing seagrass beds that suffered acute injuries due to vessel activity, including propeller scars and vessel hull grounding injuries. Vessel damage restoration projects may have incorporated topographic alterations (e.g., filling with sediment or sediment in geotextile tubes), transplanting, or merely the removal of derelict vessels.

At each site, field surveys were conducted to evaluate seagrass abundance, measured in percent cover, in restored and natural reference beds. Seagrass areas nearest to restoration beds and visible in available aerial imagery were selected as reference beds. Seagrass percent cover was sampled using 1-m² PVC quadrats, subdivided into 100 equally sized cells, each with an area of 100 cm². Seagrass percent cover values were calculated as the number of 100-cm² cells where seagrass was present within the 1-m² quadrat; species-specific percent cover values were also recorded. Footprints of the seagrass restoration areas were mapped in ArcGIS (Esri) using coordinates or georeferenced maps obtained from monitoring reports. Quadrat locations were selected by random point generation within restored seagrass areas and local natural reference beds (Table 1). In some sites, such as propeller scars and other vessel damage injuries, stratified quadrat sampling along transects at regular intervals (2- to 4-m) was used to collect data in restored and adjacent reference areas outside of the injury (Supplemental Table S2).

Sampling took place in two phases; from April to June of 2016, and from August to December of 2018. Quadrat sampling points were located in the field using a handheld DGPS Trimble with \pm 10-cm accuracy. Sampling effort varied between sites based on restoration area, the number of spatially distinct features associated with the restoration (e.g., vessel injuries, transplant beds, etc.), and logistical constraints—on average covering 6.6% of the restoration project area. A total of 2490 quadrat samples were taken from restored and paired reference beds at the 33 sites visited for this study, with references sampled at 60% effort of their respective restorations, on average.

Data analysis. Univariate seagrass community structure metrics of percent cover and Inverse Simpson Diversity index $(1/\lambda)$ in restored beds were evaluated relative to reference beds. Two methods were used: (1) pairwise comparisons of univariate metrics to establish the number of seagrass restoration projects that had significantly lower values than references (vote counting), and (2) the overall mean difference between paired restored and reference beds ($\Delta \mu = \mu_{Restored} - \mu_{Reference}$) to determine the effect of restoration on seagrass cover and diversity. Data obtained from quadrat samples did not meet the assumptions of parametric statistics and did not fit a known distribution, thus, non-parametric resampling-based methods were applied to raw data.

Differences in seagrass percent cover and species diversity $(1/\lambda)$ between restored and reference beds were analyzed in each site using two-tailed asymptotic permutation tests with the R package 'perm'⁵⁵. *P*-value adjustments were applied to control for false discovery rate using the Benjamin-Hochberg procedure⁵⁶. The effect of seagrass restoration on percent cover and diversity in comparison to references, overall and within restoration types, was analyzed with stratified bootstrap tests on paired mean differences with resampling constrained within site to account for site-specific dependencies (9,999 resamples)⁵⁷. Bias-corrected and accelerated bootstrap confidence intervals⁵⁸ for values of paired mean differences were generated using the 'boot' R package⁵⁹. Bootstrap confidence intervals of values for paired mean differences that did not include zero were considered significantly different. Percent change values of univariate metrics are also reported as a measure of ratio-based effect size between restored and reference site mean values ($\Delta \% = [\Delta \mu/\mu_{Reference}] \bullet 100\%$); to avoid ambiguity, mean difference values of seagrass percent cover are expressed in percentage points (pp). All analyses were conducted using the R statistical programming environment⁶⁰.

Seagrass meadows in coastal Florida are composed of several species, so comparison of seagrass community composition in restored compared to reference beds was also of interest. Species relative abundance data (percent cover) were square-root transformed and used to create a Bray-Curtis dissimilarity matrix for multivariate analysis. A two-way permutational multivariate analysis of variance test (PERMANOVA; 9,999 permutations), with permutations stratified by site, was used to evaluate the effect of bed type (restored/reference) and restoration type (sediment modification/transplant/vessel damage repair) on community composition⁶¹. Significant interactions were followed up with pairwise comparisons of bed type within each restoration type. Community compositional dissimilarity within each restoration type was visualized using non-metric multidimensional scaling (nMDS) plots based on site mean values. Similarity percentage analysis (SIMPER) was used to identify the contribution of individual seagrass species to the overall Bray-Curtis dissimilarity between restored and reference beds⁶². Empty samples and sites that contained no seagrass in restored beds (i.e. AH, AI, H, M; Table 1) were omitted from multivariate and diversity analysis. Multivariate seagrass community structure data were analyzed using the R package 'vegan⁶³.

The influence of restoration age on mean difference values in seagrass percent cover and diversity between paired restored and reference beds within sites were evaluated for each restoration type using linear regression. Sites that contained no seagrass in restored beds were omitted from this analysis. Restoration efforts took place in three phases over 4 years in site E; these features were treated as independent sites for temporal analysis.

The design of projects at some sites required modified analytical procedures. Project K was treated as two sites (K1, K2) to separate transplant and sediment modification features that were implemented under the same permit. An adjacent natural reference could not be identified for site AE, and so natural reference data from a local site within the same bay (AC) was substituted. A local reference was not identified for site Q, and so data from the two nearest sites, AJ and S, were pooled and substituted. No seagrass was found in restored or reference beds in sites AK and R, apparently due to system-wide seagrass loss; these sites were omitted from paired comparative analysis. Means are given with ± 1 standard error unless specified otherwise.

Data availability

All data generated or analyzed during this study are included in this published article (and its Supplementary Information Files).

Received: 15 July 2019; Accepted: 4 October 2019; Published online: 29 October 2019

References

- 1. Blandon, A. & zu Ermgassen, P. S. E. Quantitative estimate of commercial fish enhancement by seagrass habitat in southern Australia. *Estuar. Coast. Shelf Sci.* 141, 1–8 (2014).
- 2. Unsworth, R. K. F. & Cullen, L. C. Recognising the necessity for Indo-Pacific seagrass conservation. Conserv. Lett. 3, 63-73 (2010).
- 3. McArthur, L. C. & Boland, J. W. The economic contribution of seagrass to secondary production in South Australia. *Ecol. Modell.* **196**, 163–172 (2006).
- Christianen, M. J. A. *et al.* Low-canopy seagrass beds still provide important coastal protection services. *PLoS One* 8, e62413 (2013).
 Chen, S.-N., Sanford, L. P., Koch, E. W., Shi, F. & North, E. W. A nearshore model to investigate the effects of seagrass bed geometry
- on wave attenuation and suspended sediment transport. *Estuar. Coasts* 30, 296–310 (2007).
 6. Lee, K.-S. & Dunton, K. H. Inorganic nitrogen acquisition in the seagrass *Thalassia testudinum*: Development of a whole-plant nitrogen budget. *Limnol. Oceanogr.* 44, 1204–1215 (1999).
- 7. Short, F. T. & Wyllie-Echeverria, S. Natural and human-induced disturbance of seagrasses. Environ. Conserv. 23, 17-27 (1996).
- 8. Duarte, C. M. The future of seagrass meadows. Environ. Conserv. 29, 192-206 (2002).
- 9. Waycott, M. et al. Accelerating loss of seagrasses across the globe threatens coastal ecosystems. Proc. Natl. Acad. Sci. 106, 12377-12381 (2009).
- 10. Jayathilake, D. R. M. & Costello, M. J. A modelled global distribution of the seagrass biome. Biol. Conserv. 226, 120–126 (2018).
- 11. Fonseca, M. S., Kenworthy, W. J. & Thayer, G. W. Guidlines for the conservation and restoration of seagrasses in the United States and adjacent waters. *Science for Solutions* (1998).
- Greiner, J. T., McGlathery, K. J., Gunnell, J. & McKee, B. A. Seagrass restoration enhances "Blue Carbon" sequestration in coastal waters. PLoS One 8, e72469 (2013).
- 13. van Katwijk, M. M. *et al.* Global analysis of seagrass restoration: the importance of large-scale planting. *J. Appl. Ecol.* **53**, 567–578 (2016).
- 14. Bayraktarov, E. et al. The cost and feasibility of marine coastal restoration. Ecol. Appl. 26, 1055–1074 (2015).
- 15. Fonseca, M. S. Addy Revisited: What has changed with seagrass restoration in 64 years? Ecol. Restor. 29, 73-81 (2011).
- 16. SER (Society for Ecological Restoration International Science & Policy Working Group). International primer on ecological restoration (2004).
- Tay Evans, N. & Short, F. T. Functional trajectory models for assessment of transplanted eelgrass, Zostera marina L., in the Great Bay Estuary, New Hampshire. Estuaries 28, 936–947 (2005).
- Fishman, J. R., Orth, R. J., Marion, S. & Bieri, J. A comparative test of mechanized and manual transplanting of eelgrass, Zostera marina, in Chesapeake Bay. Restor. Ecol. 12, 214–219 (2004).
- Bell, S. S., Tewfik, A., Hall, M. O. & Fonseca, M. S. Evaluation of seagrass planting and monitoring techniques: Implications for assessing restoration success and habitat equivalency. *Restor. Ecol.* 16, 407–416 (2008).
- Sheridan, P., McMahan, G., Hammerstrom, K. & Pulich, W. Jr. Factors affecting restoration of *Halodule wrightii* to Galveston Bay, Texas. *Restor. Ecol.* 6, 144–158 (1998).
- 21. Statton, J., Dixon, K. W., Hovey, R. K. & Kendrick, G. A. A comparative assessment of approaches and outcomes for seagrass revegetation in Shark Bay and Florida Bay. *Mar. Freshw. Res.* 63, 984 (2012).
- 22. Bell, S. S., Middlebrooks, M. L. & Hall, M. O. The value of long-term assessment of restoration: support from a seagrass investigation. *Restor. Ecol.* 22, 304–310 (2014).
- Thom, R. M., Diefenderfer, H. L., Vavrinec, J. & Borde, A. B. Restoring resiliency: Case studies from Pacific Northwest estuarine eelgrass (*Zostera marina l.*) ecosystems. *Estuar. Coasts* 35, 78–91 (2012).
- Furman, B. T., Merello, M., Shea, C. P., Kenworthy, W. J. & Hall, M. O. Monitoring of physically restored seagrass meadows reveals a slow rate of recovery for *Thalassia testudinum. Restor. Ecol.* 27, 421–430 (2019).
- 25. Cunha, A. H. et al. Changing paradigms in seagrass restoration. Restor. Ecol. 20, 427-430 (2012).
- Turner, R. E., Redmond, A. M. & Zedler, J. B. Count it by acre or function mitigation adds up to net loss of wetlands. Natl. Wetl. Newsl. 23, 5–16 (2001).
- 27. Odum, H. T., Odum, E. C. & Brown, M. T. Environment and Society in Florida. (Routledge, 2018).
- Fonseca, M. & Bell, S. Influence of physical setting on seagrass landscapes near Beaufort, North Carolina, USA. Mar. Ecol. Prog. Ser. 171, 109–121 (1998).
- 29. van der Heide, T. *et al.* Positive feedbacks in seagrass ecosystems: implications for success in conservation and restoration. *Ecosystems* **10**, 1311–1322 (2007).
- 30. Maxwell, P. S. *et al.* The fundamental role of ecological feedback mechanisms for the adaptive management of seagrass ecosystems a review. *Biol. Rev.* 92, 1521–1538 (2017).
- de Boer, W. F. Seagrass-sediment interactions, positive feedbacks and critical thresholds for occurrence: a review. *Hydrobiologia* 591, 5–24 (2007).
- 32. Koch, E. W. Beyond light: Physical, geological, and geochemical parameters as possible submersed aquatic vegetation habitat requirements. *Estuaries* 24, 1–17 (2001).
- 33. Rezek, R. J., Lebreton, B., Sterba-Boatwright, B. & Beseres Pollack, J. Ecological structure and function in a restored versus natural salt marsh. *PLoS One* **12**, e0189871 (2017).
- 34. Craft, C. et al. The pace of ecosystem development of constructed Spartina alterniflora marshes. Ecol. Appl. 13, 1417–1432 (2003).
- Kaldy, J. E., Dunton, K. H., Kowalski, J. L. & Lee, K.-S. Factors controlling seagrass revegetation onto dredged material deposits: A case study in lower Laguna Madre, Texas. Source J. Coast. Res. J. Coast. Res. 20, 292–300 (2004).
- Gallegos, M., Merino, M., Rodriguez, A., Marba, N. & Duarte, C. Growth patterns and demography of pioneer Caribbean seagrasses Halodule wrightii and Syringodium filiforme. Mar. Ecol. Prog. Ser. 109, 99–104 (1994).
- Fourqurean, J. W., Powell, G. V. N., Kenworthy, W. J. & Zieman, J. C. The effects of long-term manipulation of nutrient supply on competition between the seagrasses *Thalassia testudinum* and *Halodule wrightii* in Florida Bay. Oikos 72, 349 (1995).
- Kenworthy, W. J., Fonseca, M. S., Whitfield, P. E. & Hammerstrom, K. K. Analysis of seagrass recovery in experimental excavations and propeller-scar disturbances in the Florida Keys National Marine Sanctuary. J. Coast. Res. 37, 75–85 (2002).
- Kenworthy, W. J., Hall, M. O., Hammerstrom, K. K., Merello, M. & Schwartzschild, A. Restoration of tropical seagrass beds using wild bird fertilization and sediment regrading. *Ecol. Eng.* 112, 72–81 (2018).
- Dawes, C. J., Andorfer, J., Rose, C., Uranowski, C. & Ehringer, N. Regrowth of the seagrass *Thalassia testudinum* into propeller scars. *Aquat. Bot.* 59, 139–155 (1997).

- Whitfield, P. E., Kenworthy, W. J., Hammerstrom, K. K. & Fonseca, M. S. The role of a hurricane in the expansion of disturbances initiated by motor vessels on seagrass banks. J. Coast. Res. 86–99 (2002).
- Patriquin, D. G. "Migration" of blowouts in seagrass beds at Barbados and Carriacou, West Indies, and its ecological and geological implications. Aquat. Bot. 1, 163–189 (1975).
- Uhrin, A. V., Kenworthy, W. J. & Fonseca, M. S. Understanding uncertainty in seagrass injury recovery: an information-theoretic approach. *Ecol. Appl.* 21, 1365–1379 (2011).
- 44. Hallac, D. E., Sadle, J., Pearlstine, L., Herling, F. & Shinde, D. Boating impacts to seagrass in Florida Bay, Everglades National Park, Florida, USA: links with physical and visitor-use factors and implications for management. *Mar. Freshw. Res.* 63, 1117 (2012).
- Fonseca, M. S., Julius, B. E. & Kenworthy, W. J. Integrating biology and economics in seagrass restoration: How much is enough and why? Ecol. Eng. 15, 227–237 (2000).
- 46. Ruiz-Jaen, M. C. & Mitchell Aide, T. Restoration success: How is it being measured? Restor. Ecol. 13, 569-577 (2005).
- La Peyre, M., Furlong, J., Brown, L. A., Piazza, B. P. & Brown, K. Oyster reef restoration in the northern Gulf of Mexico: Extent, methods and outcomes. *Ocean Coast. Manag.* 89, 20–28 (2014).
- Miller, S. W., Budy, P. & Schmidt, J. C. Quantifying macroinvertebrate responses to in-stream habitat restoration: Applications of meta-analysis to river restoration. *Restor. Ecol.* 18, 8–19 (2010).
- 49. Kondolf, G. M. et al. Two decades of river restoration in California: What can we learn? Restor. Ecol. 15, 516–523 (2007).
- Dale, P. E. R., Knight, J. M. & Dwyer, P. G. Mangrove rehabilitation: a review focusing on ecological and institutional issues. Wetl. Ecol. Manag. 22, 587–604 (2014).
- Seavy, N. E. & Howell, C. A. How can we improve information delivery to support conservation and restoration decisions? *Biodivers. Conserv.* 19, 1261–1267 (2010).
- 52. Warren, R. S. et al. Salt marsh restoration in Connecticut: 20 years of science and management. Restor. Ecol. 10, 497-513 (2002).
- Lorenz, A. W., Haase, P., Januschke, K., Sundermann, A. & Hering, D. Revisiting restored river reaches Assessing change of aquatic and riparian communities after five years. Sci. Total Environ. 613–614, 1185–1195 (2018).
- Thorhaug, A., Poulos, H. M., López-Portillo, J., Ku, T. C. W. & Berlyn, G. P. Seagrass blue carbon dynamics in the Gulf of Mexico: Stocks, losses from anthropogenic disturbance, and gains through seagrass restoration. Sci. Total Environ. 605–606, 626–636 (2017).
- 55. Fay, M. P. & Shaw, P. A. Exact and asymptotic weighted logrank tests for interval censored data: The interval R Package. J. Stat. Softw. 36 (2010).
- Benjamini, Y. & Hochberg, Y. On the adaptive control of the false discovery rate in multiple testing with independent statistics. J. Educ. Behav. Stat. 25, 60–83 (2000).
- 57. Davison, A. C. & Hinkley, D. V. Bootstrap Methods and Their Application. (Cambridge University Press, 1997).
- 58. Efron, B. Better Bootstrap Confidence Intervals. J. Am. Stat. Assoc. 82, 171 (1987).
- 59. Canty, A. & Ripley, B. boot: Bootstrap R (S-Plus) functions. R Packag. version 3-7 (2016).
- 60. R Development Core Team. R: A language and environment for statistical computing. *R Found. Stat. Comput.* http://www.r-project. org/ (2016).
- 61. Anderson, M. J. A new method for non-parametric multivariate analysis of variance. Austral Ecol. 26, 32–46 (2001).
- 62. Clarke, K. R. Non-parametric multivariate analyses of changes in community structure. Austral Ecol. 18, 117–143 (1993).
- 63. Oksanen, J. et al. vegan: Community Ecology Package. Cran Available at, https://cran.r-project.org/web/packa (2016).

Acknowledgements

This study was funded by the Gulf Research Program of the National Academy of Sciences, Research Practice Grant # 200008917, S.S. Bell, Principal Investigator. We thank Manuel Merello, Donna O'Dell, and Mike Wheeler of the Florida Fish and Wildlife Conservation Commission for their assistance with fieldwork and logistical support. We also appreciate the thoughtful comments from two anonymous reviewers which helped to improve upon earlier versions of the manuscript.

Author contributions

R.J.R., S.S.B., M.O.H. and B.T.F. conceived and designed the project; R.P.J. acquired historic monitoring reports; R.J.R., B.T.F. and R.P.J. collected field data; analysis and data interpretation was conducted by R.J.R., B.T.F. and S.S.B.; R.J.R. wrote the first manuscript draft; B.T.F., S.S.B. and M.O.H. substantively revised the manuscript.

Competing interests

The authors declare no competing interests.

Additional information

Supplementary information is available for this paper at https://doi.org/10.1038/s41598-019-51856-9.

Correspondence and requests for materials should be addressed to S.S.B.

Reprints and permissions information is available at www.nature.com/reprints.

Publisher's note Springer Nature remains neutral with regard to jurisdictional claims in published maps and institutional affiliations.

Open Access This article is licensed under a Creative Commons Attribution 4.0 International License, which permits use, sharing, adaptation, distribution and reproduction in any medium or format, as long as you give appropriate credit to the original author(s) and the source, provide a link to the Creative Commons license, and indicate if changes were made. The images or other third party material in this article are included in the article's Creative Commons license, unless indicated otherwise in a credit line to the material. If material is not included in the article's Creative Commons license and your intended use is not permitted by statutory regulation or exceeds the permitted use, you will need to obtain permission directly from the copyright holder. To view a copy of this license, visit http://creativecommons.org/licenses/by/4.0/.

© The Author(s) 2019

Terms and Conditions

Springer Nature journal content, brought to you courtesy of Springer Nature Customer Service Center GmbH ("Springer Nature").

Springer Nature supports a reasonable amount of sharing of research papers by authors, subscribers and authorised users ("Users"), for smallscale personal, non-commercial use provided that all copyright, trade and service marks and other proprietary notices are maintained. By accessing, sharing, receiving or otherwise using the Springer Nature journal content you agree to these terms of use ("Terms"). For these purposes, Springer Nature considers academic use (by researchers and students) to be non-commercial.

These Terms are supplementary and will apply in addition to any applicable website terms and conditions, a relevant site licence or a personal subscription. These Terms will prevail over any conflict or ambiguity with regards to the relevant terms, a site licence or a personal subscription (to the extent of the conflict or ambiguity only). For Creative Commons-licensed articles, the terms of the Creative Commons license used will apply.

We collect and use personal data to provide access to the Springer Nature journal content. We may also use these personal data internally within ResearchGate and Springer Nature and as agreed share it, in an anonymised way, for purposes of tracking, analysis and reporting. We will not otherwise disclose your personal data outside the ResearchGate or the Springer Nature group of companies unless we have your permission as detailed in the Privacy Policy.

While Users may use the Springer Nature journal content for small scale, personal non-commercial use, it is important to note that Users may not:

- 1. use such content for the purpose of providing other users with access on a regular or large scale basis or as a means to circumvent access control;
- 2. use such content where to do so would be considered a criminal or statutory offence in any jurisdiction, or gives rise to civil liability, or is otherwise unlawful;
- 3. falsely or misleadingly imply or suggest endorsement, approval, sponsorship, or association unless explicitly agreed to by Springer Nature in writing;
- 4. use bots or other automated methods to access the content or redirect messages
- 5. override any security feature or exclusionary protocol; or
- 6. share the content in order to create substitute for Springer Nature products or services or a systematic database of Springer Nature journal content.

In line with the restriction against commercial use, Springer Nature does not permit the creation of a product or service that creates revenue, royalties, rent or income from our content or its inclusion as part of a paid for service or for other commercial gain. Springer Nature journal content cannot be used for inter-library loans and librarians may not upload Springer Nature journal content on a large scale into their, or any other, institutional repository.

These terms of use are reviewed regularly and may be amended at any time. Springer Nature is not obligated to publish any information or content on this website and may remove it or features or functionality at our sole discretion, at any time with or without notice. Springer Nature may revoke this licence to you at any time and remove access to any copies of the Springer Nature journal content which have been saved.

To the fullest extent permitted by law, Springer Nature makes no warranties, representations or guarantees to Users, either express or implied with respect to the Springer nature journal content and all parties disclaim and waive any implied warranties or warranties imposed by law, including merchantability or fitness for any particular purpose.

Please note that these rights do not automatically extend to content, data or other material published by Springer Nature that may be licensed from third parties.

If you would like to use or distribute our Springer Nature journal content to a wider audience or on a regular basis or in any other manner not expressly permitted by these Terms, please contact Springer Nature at

onlineservice@springernature.com